City Council Agenda Memo



City Council Meeting Date: 7/24/2014

TO: Larry D. Gilley, City Manager

FROM: Jon James, AICP Director of Planning and Development Services

SUBJECT: First reading on an ordinance for Case No. Z-2014-29, a request from Ken Musgrave, agent Tal Fillingim, to rezone property from AO (Agricultural Open Space) to RS-8 (Single-Family Residential) zoning, being 27.60 acres located at 6301 Arapaho Trail, at the south end of Traditions Way; and setting a public hearing for August 14, 2014.

#### **GENERAL INFORMATION**

Currently, the property is undeveloped. This is located at the south end of Tradition Drive and will be an extension for the next phase of the Wylie Legacies subdivision. The adjacent properties to the north, south, and west are generally developed with single-family homes. The Wylie High School exists to the north of this subdivision across Antilley Rd. The requested RS-8 zoning would allow for the next phase of the development.

The Future Land Use section of the Comprehensive Plan designates this area low-density development. The requested zoning will allow for the development of single-family homes consistent with the existing homes in the subdivision and the general area. The requested zoning is compatible with the adjacent uses and the Comprehensive Plan.

#### **STAFF RECOMMENDATION**

Staff recommends approval as requested.

#### **BOARD OR COMMISSION RECOMMENDATION**

The Planning and Zoning Commission recommends approval by a vote of 5 in favor (Calk Ellinger, Glenn, Rosenbaum, and Famble), none opposed, and 1 abstained (Bixby).

Ordinance Staff Report with Maps

Prepared by:		Disposition by City Council	
		□ Approved Ord/Res#	
Name: <u>Ben Bryner</u>		Denied	
Title: Planning Services Manager	Item No. $6.7$	□ Other	
July 15, 2014		City Secretary	

ORDINANCE NO.

AN ORDINANCE OF THE CITY OF ABILENE, TEXAS, AMENDING CHAPTER 23, "LAND DEVELOPMENT CODE," OF THE ABILENE MUNICIPAL CODE, BY CHANGING THE ZONING DISTRICT BOUNDARIES AFFECTING CERTAIN PROPERTIES; CALLING A PUBLIC HEARING; PROVIDING A PENALTY AND AN EFFECTIVE DATE.

BE IT ORDAINED BY THE CITY COUNCIL OF THE CITY OF ABILENE, TEXAS:

PART 1: That Chapter 23, part known as the Land Development Code of the City of Abilene, is hereby amended by changing the zoning district boundaries as set out in Exhibit "A," attached hereto and made a part of this ordinance for all purposes.

PART 2: That any person, firm or corporation violating any of the provisions of this chapter shall be deemed guilty of a misdemeanor, and upon conviction thereof, shall be punished by a fine of not more than Five Hundred Dollars (\$500.00). Each day such violation shall continue or be permitted to continue, shall be deemed a separate offense.

PART 3: That the Planning Director be, and is hereby authorized and directed to change the official Zoning Map of the City of Abilene to correctly reflect the amendments thereto.

PASSED ON FIRST READING this <u>24<sup>th</sup></u> day of <u>July</u>, A.D. <u>2014</u>.

A notice of the time and place, where and when said ordinance would be given a public hearing and considered for final passage, was published in the Abilene Reporter-News, a daily newspaper of general circulation in the City of Abilene, said publication being on the  $20^{\text{th}}$  day of June, 2014, the same being more than fifteen (15) days prior to a public hearing to be held in the Council Chamber of the City Hall in Abilene, Texas, at 8:30 a.m., on the  $14^{\text{th}}$  day of August, 2014 to permit the public to be heard prior to final consideration of this ordinance. Said ordinance, being a penal ordinance, becomes effective ten (10) days after its publication in the newspaper, as provided by Section 19 of the Charter of the City of Abilene.

PASSED ON SECOND AND FINAL READING THIS <u>14<sup>th</sup></u> day of <u>August</u>, A.D. <u>2014</u>.

ATTEST:

CITY SECRETARY

MAYOR

APPROVED:

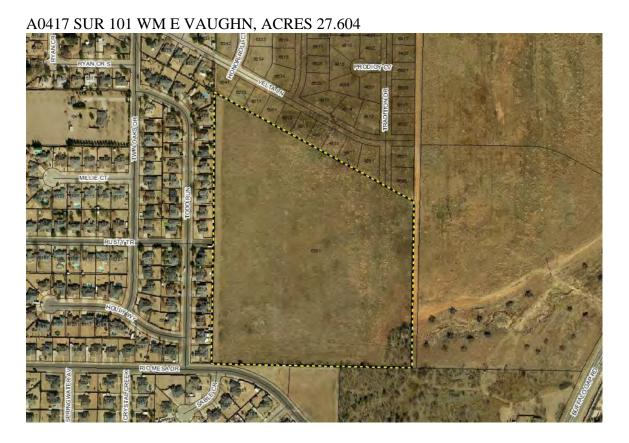
CITY ATTORNEY

ORDINANCE NO.

#### EXHIBIT "A"

Rezone property from AO (Agricultural Open Space) to RS-8 (Single-Family Residential) zoning.

Legal Description:



Location: 6301 Arapaho Trail, at the south end of Traditions Way

-END-

6.7 Page 3

# ZONING CASE Z-2014-29 STAFF REPORT

#### **APPLICANT INFORMATION:**

Ken Musgrave Agent: Tal Fillingim

## **HEARING DATES:**

Planning & Zoning Commission: July 7, 2014 City Council 1<sup>st</sup> Reading: July 24, 2014 City Council 2<sup>nd</sup> Reading: August 14, 2014

# LOCATION:

Being 27.60 acres located at 6301 Arapaho Trail, at the south end of Traditions Way

#### **REQUESTED ACTION:**

Rezone property from AO (Agricultural Open Space) to RS-8 (Single-Family Residential) zoning

## SITE CHARACTERISTICS:

The subject parcel totals approximately 27.60 acres and is currently zoned AO. The parcel is undeveloped. The adjacent properties are zoned RS-8 to the north, RS-6 (Single-Family Residential) to the west, RS-8 & AO to the south, and PD (Planned Development) to the east.

## **ZONING HISTORY:**

The property annexed in 1980 and was zoned AO at that time.

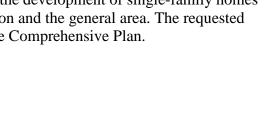
## ANALYSIS:

• <u>Current Planning Analysis</u>

Currently, the property is undeveloped. This is located at the south end of Tradition Drive and will be an extension for the next phase of the Wylie Legacies subdivision. The adjacent properties to the north, south, and west are generally developed with single-family homes. The Wylie High School exists to the north of this subdivision across Antilley Rd. The requested RS-8 zoning would allow for the next phase of the development.

• Comprehensive Planning Analysis

The Future Land Use section of the Comprehensive Plan designates this area low-density development. The requested zoning will allow for the development of single-family homes consistent with the existing homes in the subdivision and the general area. The requested zoning is compatible with the adjacent uses and the Comprehensive Plan.



	ANTILLEY RD -		/
	-FROMMENT-WY		
1000 CRAND	NORMOLOGICA PARTICIPACITY CONTRACTOR		
-EPAN CR	A DEPOSIT		- Craneouson-
IRVAN DR S	Animum -		and the second
-MILLIE CT-	11		Baymu.co
	1000 FLM		
HOLLER	1000	1	
	brannen and	100000	RESTHEL RD
THO WESA DR.	- State	(second)	
SPRINGWATER AV		and the ground the	2
New Sector		A REAL	
2 - NEADOW DR	action	-11-	



#### PLANNING STAFF RECOMMENDATION:

Staff recommends approval as requested.

#### PLANNING AND ZONING COMMISSION RECOMMENDATION:

The Planning and Zoning Commission recommends approval by a vote of 5 in favor (Calk Ellinger, Glenn, Rosenbaum, and Famble), none opposed, and 1 abstained (Bixby).

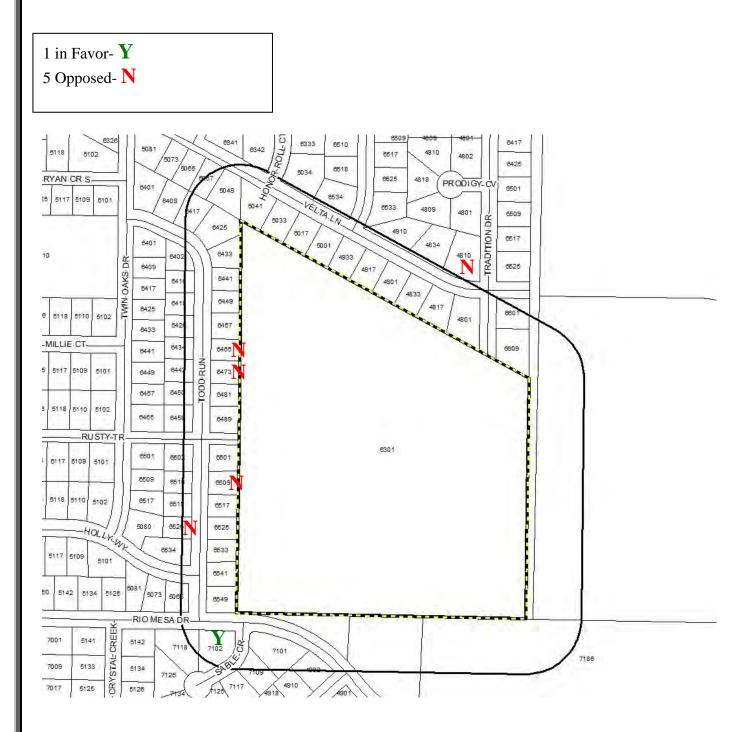
# **NOTIFICATION:**

Property owners within a 200-foot radius were notified of the request.

OWNER	ADDRESS	RESPONSE
CAMPBELL PAUL S	6418 TODD RUN	
RENFRO-GREENFIELD RENEE	6525 TODD RUN	
COOK THOMAS & KATHLEEN	6518 TODD RUN	
KELLEY CODY M & MELISSA K	6481 TODD RUN	
MEDLOCK WALTER N & KAREN M	6402 TODD RUN	
HENDERSON STEVE SR	5057 VELTA LN	
HOUSE CLINTON D & CORA E	6426 TODD RUN	
SEIDENSTICKER JOHN K & DONNA E	6458 TODD RUN	
ADAMS ROBERT HOWARD III	6501 TODD RUN	
SIMMONS CATHERINE J KAERWER TRUST	6434 TODD RUN	
MITCHELL JERRY & MARGARET	6449 TODD RUN	
LA VILLA BRITTEN HOMES LLC	4917 VELTA LN	
MUSGRAVE & MUSGRAVE LLP	4834 VELTA LN	
MC BRIDE JOE P JR	6509 TODD RUN	Opposed
ARDETH REAL ESTATE LLC	6457 TODD RUN	
TORRES RICARDO & YESENIA A	6533 TODD RUN	
CITY OF ABILENE		
LANE KIMBERLY S	6410 TODD RUN	
FOWLER JAMES JACKSON & FOWLER MARY SMITH	6433 TODD RUN	
DARROW JON A	7186 BUFFALO GAP RD	
DILLARD FRANK THOMAS	7109 SABLE CR	
MORENO ALEXANDER M & M LOUISE	7118 SABLE CR	
CITY OF ABILENE		
CARTER CHAD W & CARI L	6442 TODD RUN	
FARBER DOUGLAS S	6549 TODD RUN	
MUSGRAVE & MUSGRAVE LLP	6601 TRADITION DR	
MUSGRAVE & MUSGRAVE LLP	5017 VELTA LN	
SMITH BENJAMIN & SAMANTHA D	6417 TODD RUN	
LUCAS CHRISTOPHER M & KIMBERLY R	6473 TODD RUN	Opposed
BRANCH ROBERT A & MARY J	6526 TODD RUN	Opposed
SANDBERG LARRY & THEANA	5065 HOLLY WY	
WADLEY MARK M & CYNTHIA A	6534 TODD RUN	
LEONHART ROBERT E JR & ROSE M	4902 CRYSTAL CREEK	
THORUP SCOTT ISOM & MEGAN	6342 HONOR ROLL CT	
MUSGRAVE & MUSGRAVE LLP	5033 VELTA LN	
ANDERS ROBERT H & SAMMIE	5049 VELTA LN	

Case # Z-2014-29 Updated: July 15, 2014

MUSGRAVE & MUSGRAVE LLP	5001 VELTA LN	
GRAHAM GARY JASON & RACHEL ANN	5034 VELTA LN	
LA VILLA BRITTEN HOMES LLC	4833 VELTA LN	
MUSGRAVE & MUSGRAVE LLP	4933 VELTA LN	
MUSGRAVE & MUSGRAVE LLP	5041 VELTA LN	
LACY JIM & KATHY	4810 VELTA LN	Opposed
MUSGRAVE & MUSGRAVE LLP	6533 MILESTONE DR	
MUSGRAVE & MUSGRAVE LLP	4801 VELTA LN	
MUSGRAVE & MUSGRAVE LLP	4817 VELTA LN	
GREGORY BETTY C	6450 TODD RUN	
BROWN ARTHUR T & ESTHER G	6502 TODD RUN	
KEELS GREGORY W & MARIA HELENA	6441 TODD RUN	
CORNFORTH SEAN C & MALINDA S	6517 TODD RUN	
DANIELS DONNIE R & MELISSA C	6541 TODD RUN	
BROWN NATHANAEL L & ADINA J	4910 CRYSTAL CREEK	
GRODEY ROBERT E & JOAN M	6425 TODD RUN	
MUSGRAVE & MUSGRAVE LLP	4910 VELTA LN	
MUSGRAVE & MUSGRAVE LLP	6609 TRADITION DR	
LA VILLA BRITTEN HOMES LLC	4901 VELTA LN	
BLEDSOE DONALD D		
NERF GABRIEL A & KIMBERLY M	6489 TODD RUN	
DAVIS WILLIAM B & LINDA K	6465 TODD RUN	Opposed
NEW RUDY L & PAULA	6510 TODD RUN	
KAUFMAN RANDY L & SANDRA B	7101 SABLE CR	
BROOKS WESLEY ALAN & MARY FRANCES	7102 SABLE CR	In Favor
MUSGRAVE & MUSGRAVE LLP	6534 MILESTONE DR	
MUSGRAVE & MUSGRAVE LLP	6301 ARAPAHO TR	
CAMPBELL PAUL S	6418 TODD RUN	



Case # Z-2014-29 Updated: July 15, 2014





